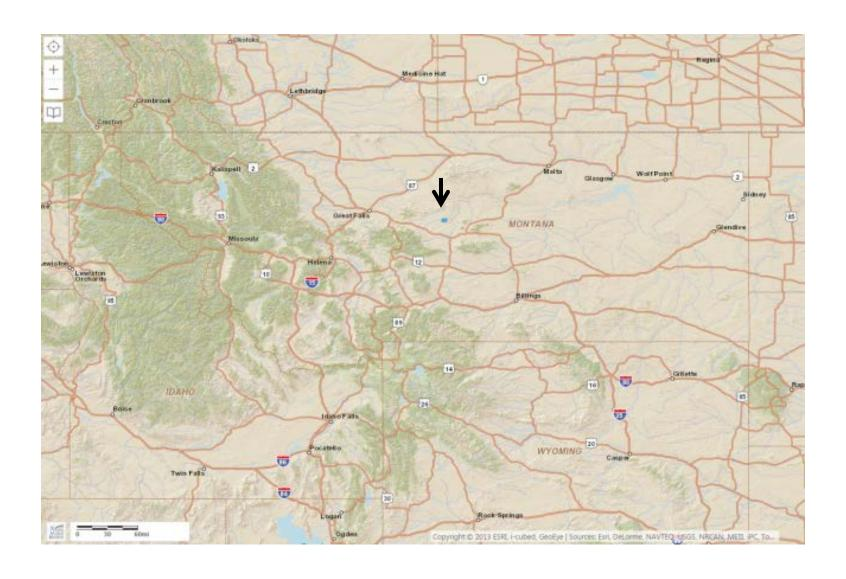
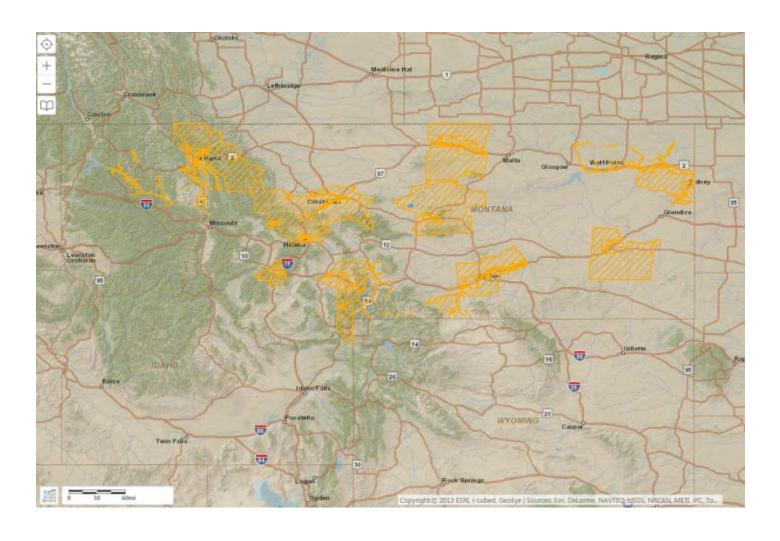
"Waters of the U.S." in Montana Farmland

Maps by Geosyntec
Analysis by American Farm Bureau Federation



Area of focus is near Denton, Montana in Fergus County.



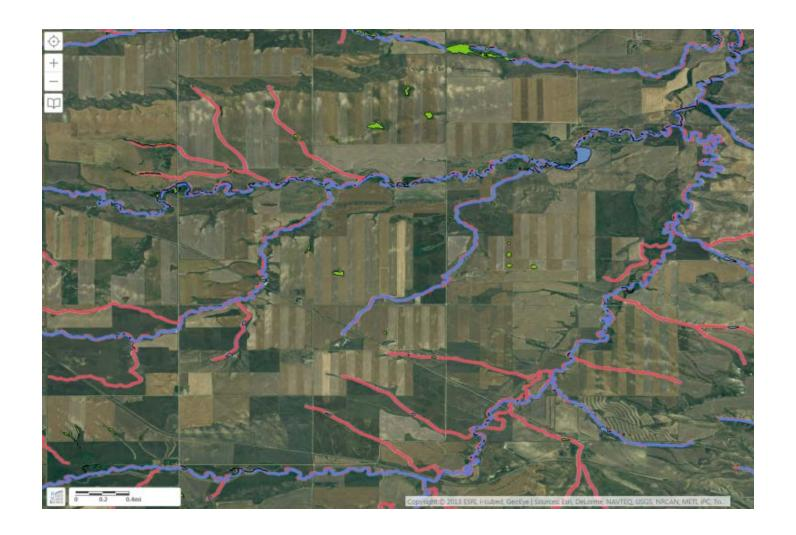
Large, 100-year flooplains, shown in hash marks, are common throughout the state.



Previous rules/guidance – Tributaries and Adjacent Wetlands

Absent case-specific "significant nexus" finding, only <u>perennial and intermittent tributaries</u> (blue lines) and adjacent wetlands (green shapes) deemed jurisdictional.

(Note: light blue shapes designate freshwater ponds.)

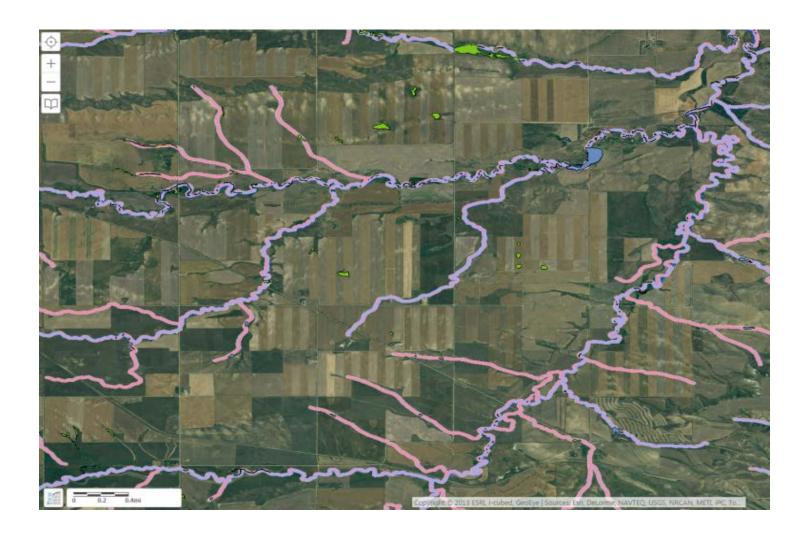


New WOTUS Rule – More Automatically Regulated "Tributaries"

Ephemeral tributaries (red lines) deemed jurisdictional without further analysis.

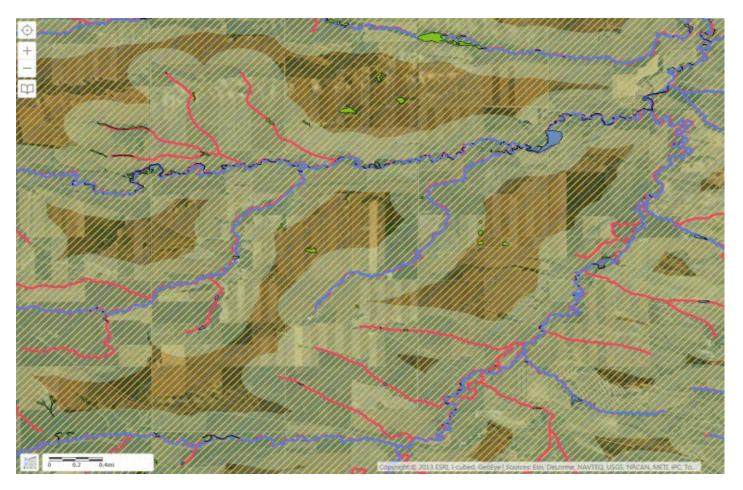
Ditches also regulated if "excavated in" or "relocated" a tributary.

Note: This map does not show jurisdictional ditches and may not include all ephemeral tributaries.



New WOTUS Rule – Automatically Regulated Adjacent Waters

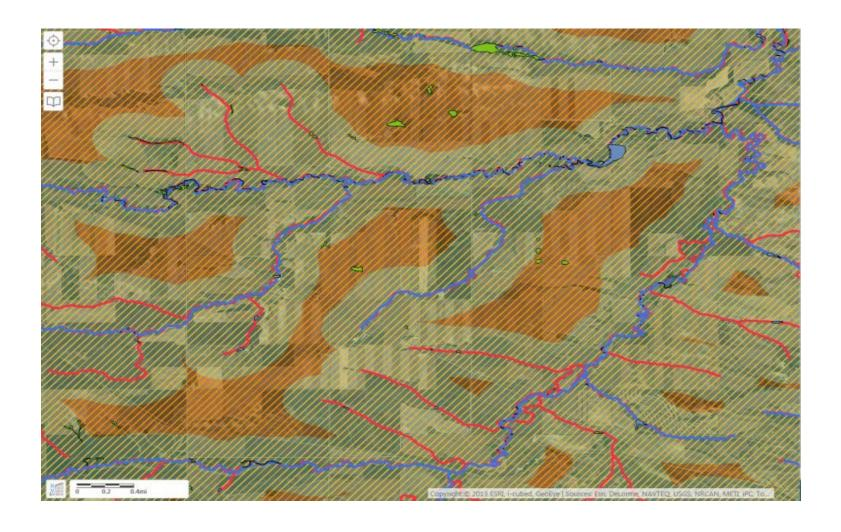
Includes all "waters"—including wetlands—that lie even partially within a 100-foot buffer (pink shading) around all perennial, intermittent and ephemeral streams.



New WOTUS Rule – More Automatically Regulated Adjacent Waters

Includes all "waters"—including wetlands—where <u>any part</u> is within the 100-year floodplain and not more than 1,500 feet from a tributary. Light green shading shows the 1,500-feet zone and hash marks show the known FEMA Flood Zone maps (which may be out-of-date or may not be relied upon by the Corps).

In this area, given the wide 100-year flood zone, any water even partially within the light green shading is an "adjacent water."



New WOTUS Rule – Maybe Regulated "Significant Nexus" Waters

Water/wetlands even partially within 4,000 feet (about ¾ mile) of a tributary can be regulated on a "significant nexus" finding. Orange shading shows land outside the adjacency zone but within the 4,000 feet zone.

Even without mapping around jurisdictional ditches, the area of possible regulation covers the entire map.

State-Wide "Waters of the U.S." Zones

Montana	Acres	Share of Total Acres
Total Acres in State	94,234,434	
Acres w/i 100-ft buffer (adjacent)	9,523,961	10%
Acres w/i 1,500-ft buffer (possibly adjacent)	81,038,377	86%
Acres w/i 4,000-ft buffer (subject to "significant nexus" finding)	92,931,227	99%